RESOLUTION NO. 26-22

A RESOLUTION ESTABLISHING PRECINCTS AND POLLING PLACES

WHEREAS, the legislature of the State of Minnesota has been redistricted; and

WHEREAS, Minnesota Statute section 204B.14, subd 3(d) requires that precinct boundaries must be established with 60 days of when the legislature has been redistricted or at least 19 weeks before the state primary election, whichever comes first; and

WHEREAS, the City of Owatonna has five wards and the boundaries of the wards established by passage of Ordinance 1630;

NOW, THEREFORE BE IT RESOLVED THAT THE City Council of the City of Owatonna, County of Steele, State of Minnesota hereby establishes the boundaries of the voting precincts as follows:

FIRST WARD - FIRST PRECINCT

That portion of the City lying east of the following boundary: From the center of the intersection of Rose Street and the east City Limits line west along the center line of Rose Street to the center of its intersection with Willow Avenue, thence south along the center line of Willow Avenue to the center of its intersection with Vine Street, thence westerly along the center line of Vine Street to the center of its intersection with Grove Avenue, thence south along the center line of Grove Avenue to the center of its intersection with Broadway Street. thence west along the center line of Broadway Street to the center of its intersection with West Park Square, thence south along the center line of West Park Square to the center of its intersection with Main Street, thence east along the center line of Main Street to the center of its intersection with South Cedar Avenue, thence south along the center line of South Cedar Avenue to the center of its intersection with Harriet Avenue, thence north along the center line of Harriet Avenue to the center of its intersection with School Street, thence east along the center line of School Street to the center of its intersection with Harriet Avenue, thence south along the center line of Harriet Avenue to the center of its intersection with South Street, thence east along the center line of South Street to the center of its intersection with Truman Avenue, thence north along the center line of Truman Avenue to the center of its intersection with Prospect Street, thence east along the center line of Prospect Street to the center of its intersection with Minnesota Avenue, thence north along the center line of Minnesota Avenue to the center of its intersection with School Street, thence east along the center line of School Street to the center of its intersection with County Road 80, thence southeasterly along the center line of County Road 80 to the east City Limits line.

FIRST WARD - SECOND PRECINCT

That portion of the City lying east of the following boundary: From the center of the intersection of 18th Street SE and the east City Limits line west along the center line of 18th Street SE to the center of its intersection with Austin Road, thence northerly along the center line of Austin Road to the center of its intersection with Lincoln Avenue, thence northerly along the center line of Lincoln Avenue to the center of its intersection with Street, thence east along the center line of South Street to the center of its intersection with Truman Avenue, thence north along the center line of Truman Avenue to the center of its intersection with Prospect Street, thence east along the center of its along the center of its intersection with Prospect Street to the center of

intersection with Minnesota Avenue, thence north along the center line of Minnesota Avenue to the center of its intersection with School Street, thence east along the center line of School Street to the center of its intersection with County Road 80, thence southeasterly along the center line of County Road 80 to the east City Limits line.

SECOND WARD - FIRST PRECINCT

That portion of the City lying within the following boundary: From the center of the intersection of Mineral Springs Road and 10th Avenue NE southwesterly along the center line of Mineral Springs Road to the center of its intersection with Bigelow Avenue, thence north along the center line of Bigelow Avenue to the center of its intersection with 14th Street NE, thence west along the center line of 14th Street NE to the center of its intersection with North Elm Avenue, thence south along the center line of North Elm Avenue to the center of its intersection with 11th Street NE, thence west along the center line of 11th Street NE to the center of its intersection with North Cedar Avenue, thence south along the center line of North Cedar Avenue to the center of its intersection with Broadway Street, thence east along the center line of Broadway Street to the center of its intersection with Grove Street, thence north along the center line of Grove Street to the center of its intersection with Vine Street. thence easterly along the center line of Vine Street to the center of its intersection with Willow Avenue, thence north along the center line of Willow Avenue to the center of its intersection with Rose Street, thence west along the center line of Rose Street to the center of its intersection with Larch Avenue, thence northerly along the center line of Larch Avenue to the center of its intersection with Cherry Street, thence northeasterly along the center line of Cherry Street to the center of its intersection with 11th Avenue NE, thence northwesterly along the center line of 11th Avenue NE to the center of its intersection with Ridge Road. thence west along the center line of Ridge Road to the center of its intersection with 10th Avenue NE, thence north along the center line of 10th Avenue NE to the center of its intersection with Mineral Springs Road, the point of beginning.

SECOND WARD - Second Precinct

That portion of the City lying east of the following boundary: From the center of the intersection of 24th Avenue NE and the north City Limits line south along the center line of 24th Avenue NE to its intersection with 26th Street NE, thence southerly along the center line of Kenyon Road to the center of its intersection with Mineral Springs Road, thence southwesterly along the center line of Mineral Springs Road to the center of its intersection with 10th Avenue NE, thence south along the center line of 10th Avenue NE to the center of its intersection with 10th Avenue NE, thence east along the center line of Ridge Road to the center of its intersection with 11th Avenue NE, thence south along the center line of 11th Avenue NE to the center line of Cherry Street to the center of its intersection with Larch Avenue, thence south along the center line of Larch Avenue to the center line of its intersection with Rose Street, thence east along the center line of Larch Avenue to the center line of its intersection with Rose Street, thence east along the center line of Larch Avenue to the center line of its intersection with Rose Street, thence east along the center line of Rose Street to the east City Limits line.

THIRD WARD - FIRST PRECINCT

That portion of the City lying north of the following boundary: From the center of the intersection of Interstate 35 and the north City Limits line southerly along the center line of Interstate 35 to the center of its intersection with West Bridge Street, thence east along the center line of West Bridge Street to the center of its intersection with Florence Avenue, thence north along the centerline of Florence Avenue to the center of its intersection with

Glendale Street, thence east along the center line of Glendale Street to the center of its intersection with State Avenue, thence south along the center line of State Avenue to the center of its intersection with Flora Street, thence east along the center line of Flora Street to the center of its intersection with Flowervale Street, thence east along the center line of Flowervale Street to the center of its intersection with Riverside Avenue, thence south along the center line of Riverside Avenue to the center of its intersection with West Bridge Street, thence east along the center line of West Bridge Street to the center of its intersection with West Bridge Street, thence east along the center line of West Bridge Street to the center of its intersection with West Park Square, thence north along the center line of West Park Square to the center of its intersection with North Cedar Avenue, thence north along the center line of Broadway Street to the center of its intersection with North Cedar Avenue, thence north along the center line of Broadway Street in the center of its intersection with the north City Limits line.

THIRD WARD - Second Precinct - That portion of the City lying west of the following boundary: From the center of the intersection of Interstate 35 and the north City Limits line southerly along the center line of Interstate 35 to the center of its intersection with West Bridge Street, thence east along the center line of West Bridge Street to the center of its intersection with Florence Avenue, thence north along the centerline of Florence Avenue to the center of its intersection with Glendale Street, thence east along the center line of Glendale Street to the center of its intersection with State Avenue, thence south along the center line of State Avenue to the center of its intersection with Flora Street, thence east along the center line of Flora Street to the center of its intersection with Flowervale Street. thence east along the center line of Flowervale Street to the center of its intersection with Riverside Avenue, thence south along the center line of Riverside Avenue to the center of its intersection with West Bridge Street, thence east along the center line of West Bridge Street to the center of its intersection with West Park Square, thence south along the center line of West Park Square to the center of its intersection with Main Street, thence east along the center line of Main Street to the center of its intersection with South Cedar Avenue, thence south along the center line of South Cedar Avenue to the center of its intersection with School Street, thence west along the center line of School Street to its intersection with Union Pacific Railroad, thence south along the center line of Union Pacific Railroad to its intersection with the south City Limits line.

FOURTH WARD - FIRST PRECINCT

That portion of the City lying within the following boundary: From the center of the intersection of Harriet Avenue and School Street south along the center line of Harriet Avenue to the center of its intersection with South Street, thence east along the center line of South Street to the center of its intersection with Lincoln Avenue, thence southerly along the center line of Lincoln Avenue to the center of its intersection with 12th Street SE, thence west along the center line of 12th Street SE to the center of its intersection with Kast Avenue, thence south along the center line of Kast Avenue to the center of its intersection with Park Street, thence west along the center line of Park Street to the center of its intersection with Austin Road, thence northwesterly along the center line of Austin Road to the center of its intersection with Hobart Street, thence west along the center of its intersection with Hobart Street, thence south Grove Avenue, thence south along the center of its intersection with Hobart Street, thence west along the center of its intersection with Hobart Street, thence south along the center line of South Grove Avenue to the center of its intersection with Hobart Street, thence west along the center line of Kast Avenue, thence west along the center line of Kast Avenue, thence south along the center of its intersection with Hobart Street, thence west along the center of its intersection with Hobart Street, thence west along the center line of South Grove Avenue to the center of its intersection with South Elm Avenue, thence south along the center line of Hobart Street to the center of its intersection with South Cedar Avenue, thence north along the center line of South Cedar Avenue to the center of its intersection with South Cedar Avenue to the center of its intersection with South Cedar Avenue to the center of its intersection with South Cedar Avenue to the center of its intersection with South Cedar Avenue to the center of its intersection with South Cedar Avenue to the center of

intersection with Holly Street, thence west along the center line of Holly Street to the center of its intersection with Linn Avenue, thence south along the center line of Linn Avenue to the center of its intersection with 16th Street SW, thence west along the center line of 16th Street SW to the center of its intersection with Mosher Avenue, thence north along the center line of Mosher Avenue to the center of its intersection with Barney Street, thence west along the center line of the center line of Barney Street to the center of its intersection with Union Pacific Railroad, thence northerly along the center line of Union Pacific Railroad to the center of its intersection with School Street, thence east along the center line of School Street to the center of its intersection with Harriet Avenue, the point of beginning.

FOURTH WARD - Second Precinct

That portion of the City lying south of the following boundary: From the center of the intersection of 18th Street SE and the east City Limits line west along the center line of 18th Street SE to the center of its intersection with Austin Road, thence northerly along the center line of Austin Road to the center of its intersection with Lincoln Avenue, thence northerly along the center line of Lincoln Avenue to the center of its intersection with 12th Street SE. thence west along the center line of 12th Street SE to the center of its intersection with Kast Avenue, thence south along the center line of Kast Avenue to the center of its intersection with Park Street, thence west along the center line of Park Street to the center of its intersection with Austin Road, thence northwesterly along the center line of Austin Road to the center of its intersection with South Grove Avenue, thence south along the center line of South Grove Avenue to the center of its intersection with Hobart Street, thence west along the center line of Hobart Street to the center of its intersection with South Elm Avenue, thence south along the center line of South Elm Avenue to the center of its intersection with Hobart Street, thence west along the center line of Hobart Street to the center of its intersection with South Cedar Avenue, thence north along the center line of South Cedar Avenue to the center of its intersection with Holly Street, thence west along the center line of Holly Street to the center of its intersection with Linn Avenue, thence south along the center line of Linn Avenue to the center of its intersection with 16th Street SW, thence west along the center line of 16th Street SW to the center of its intersection with Mosher Avenue, thence north along the center line of Mosher Avenue to the center of its intersection with Barney Street, thence west along the center line of Barney Street to the center of its intersection with Union Pacific Railroad, thence southerly along the center line of Union Pacific Railroad to the south City Limits line.

FIFTH WARD - FIRST PRECINCT

That portion of the City lying north of the following boundary: From the center of the intersection of North Cedar Avenue and the north City Limits line southerly along the center line of North Cedar Avenue to the center of its intersection with 11th Street NE, thence easterly along the center line of 11th Street NE to the center of its intersection with North Elm Avenue, thence north along the center line of North Elm Avenue to the center of its intersection with 16th Street NE, thence east along the center line of 16th Street NE to the center line of 3rd Avenue NE to the center of its intersection with 3rd Avenue NE, thence east along the center line of 3rd Avenue NE to the center of its intersection with 20th Street NE, thence east along the center line of 20th Street NE to the center of its intersection with 20th Avenue NE, thence north along the center line of 20th Street NE to the center of its intersection with 20th Avenue NE, thence north along the center line of 20th Street NE to the center of its intersection with 20th Avenue NE, thence north along the center line of 20th Street NE to the center of its intersection with 22nd Street NE, thence east along the center line of 6th Avenue NE to the center of its intersection with 22nd Street NE, thence east along the center line of 22nd Street NE to the center of its intersection with 21nd Street NE, thence east along the center line of 22nd Street NE to the center of its intersection with 21nd Street NE, thence east along the center line of 22nd Street NE to the center of its intersection with 21nd Street NE, thence east along the center line of 22nd Street NE to the center of its intersection with 21nd Street NE, thence east along the center line of 22nd Street NE to the center of its intersection with Hemlock Avenue NE, thence north along the center line of Hemlock Avenue to the north City Limits line.

FIFTH WARD - Second Precinct

That portion of the City lying north of the following boundary: From the center of the intersection of 24th Avenue NE and the north City Limits line south along the center line of 24th Avenue NE to its intersection with 26th Street NE, thence southerly along the center line of Kenyon Road to the center of its intersection with Mineral Springs Road, thence southwesterly along the center line of Mineral Springs Road to the center of its intersection with Bigelow Avenue, thence north along the center line of Bigelow Avenue to the center of its intersection with 14th Street NE, thence west along the center line of 14th Street NE to the center of its intersection with North Elm Avenue, thence north along the intersection of North Elm Avenue to the center of its intersection with 16th Street NE, thence east along the center line of 16th Street NE to the center of its intersection with 3rd Avenue NE, thence north along the center line of 3rd Avenue NE to the center of its intersection with 20th Street NE, thence east along the center line of 20th Street NE to the center of its intersection with 6th Avenue NE, thence north along the center line of 6th Avenue NE to the center of its intersection with 22nd Street NE, thence east along the center line of 22nd Street NE to the center of its intersection with Hemlock Avenue NE, thence north along the center line of Hemlock Avenue to the north City Limits line; and,

the polling places for each of the precincts shall be located at the following locations:

Ward 1 / Precinct 1: Trinity Lutheran Church, 609 Lincoln Avenue Ward 1 / Precinct 2: Associated Church, 800 Havana Road Ward 2 / Precinct 1: Owatonna Public Library, 105 North Elm Avenue Ward 2 / Precinct 2: Bethel Church, 1611 Hemlock Avenue Ward 3 / Precinct 1 Owatonna Arts Center, City Administration Building Ward 3 / Precinct 2: Emmanual Lutheran Church, 750 Jeffrey Street Ward 4 / Precinct 1: Sacred Heart Parish Center, 739 South Oak Ward 4 / Precinct 2: Steele County History Center, 1790 Austin Road Ward 5 / Precinct 1: Grace Baptist Church, 265 NE 26th Street Ward 5 / Precinct 2: Our Savior's Lutheran Church, 1909 St. Paul Road

Attached to this resolution is a map confirming the said precincts and the location of each polling places.

Passed and adopted this 15th day of March, with the following vote:

Aye 6 ; No 0 ; Absent 1 .

Approved and signed this 15th day of March , 2022.

Thomas A. Kuntz, Mayor

ATTEST:

Kris Busse, City Administrator/City Clerk

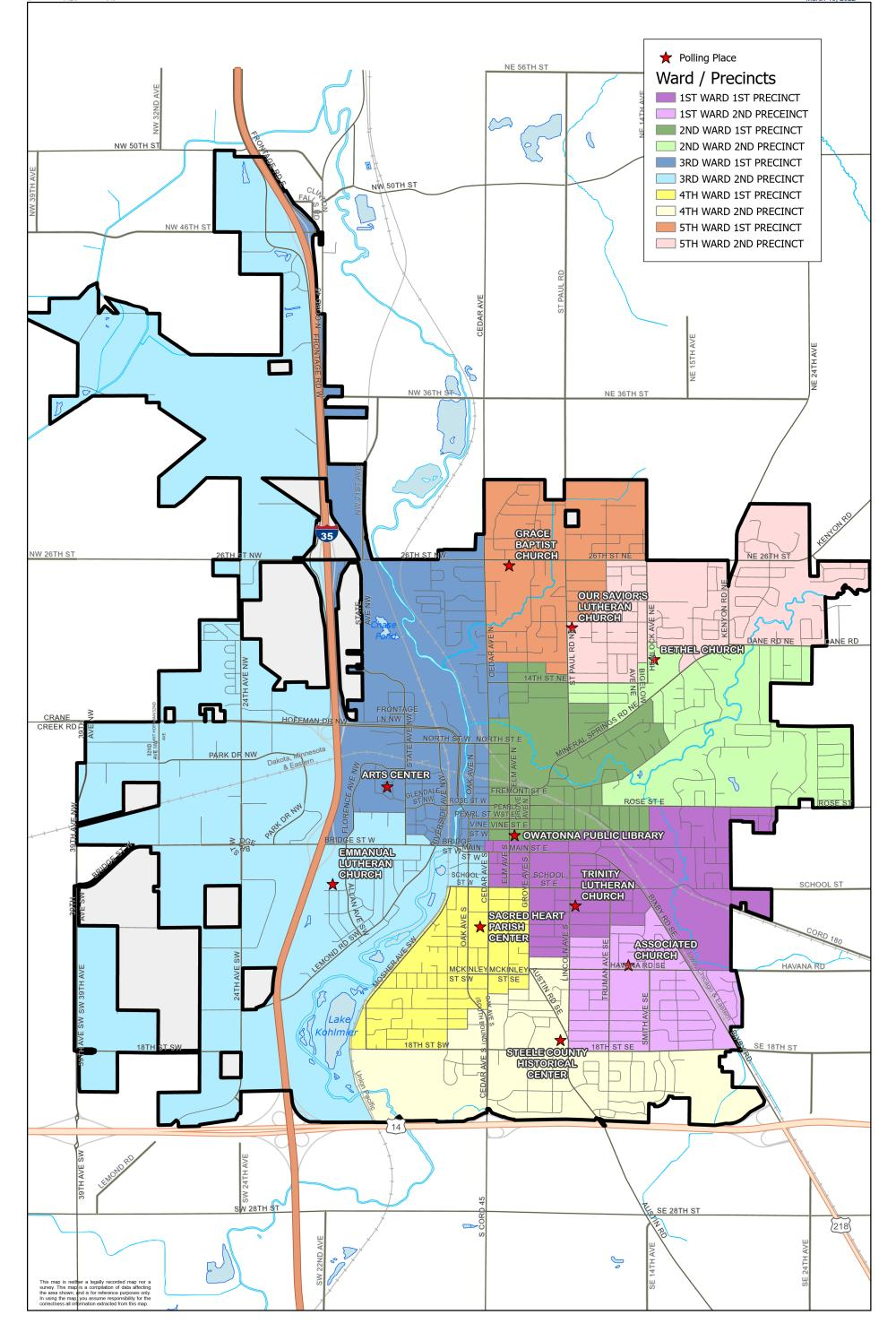
Document Number: 223297 Filed on May 20, 2022 Office of the Minnesota Secretary of State, Steve Simon



City Of Owatonna Ward Precincts

Steele County, Minnesota



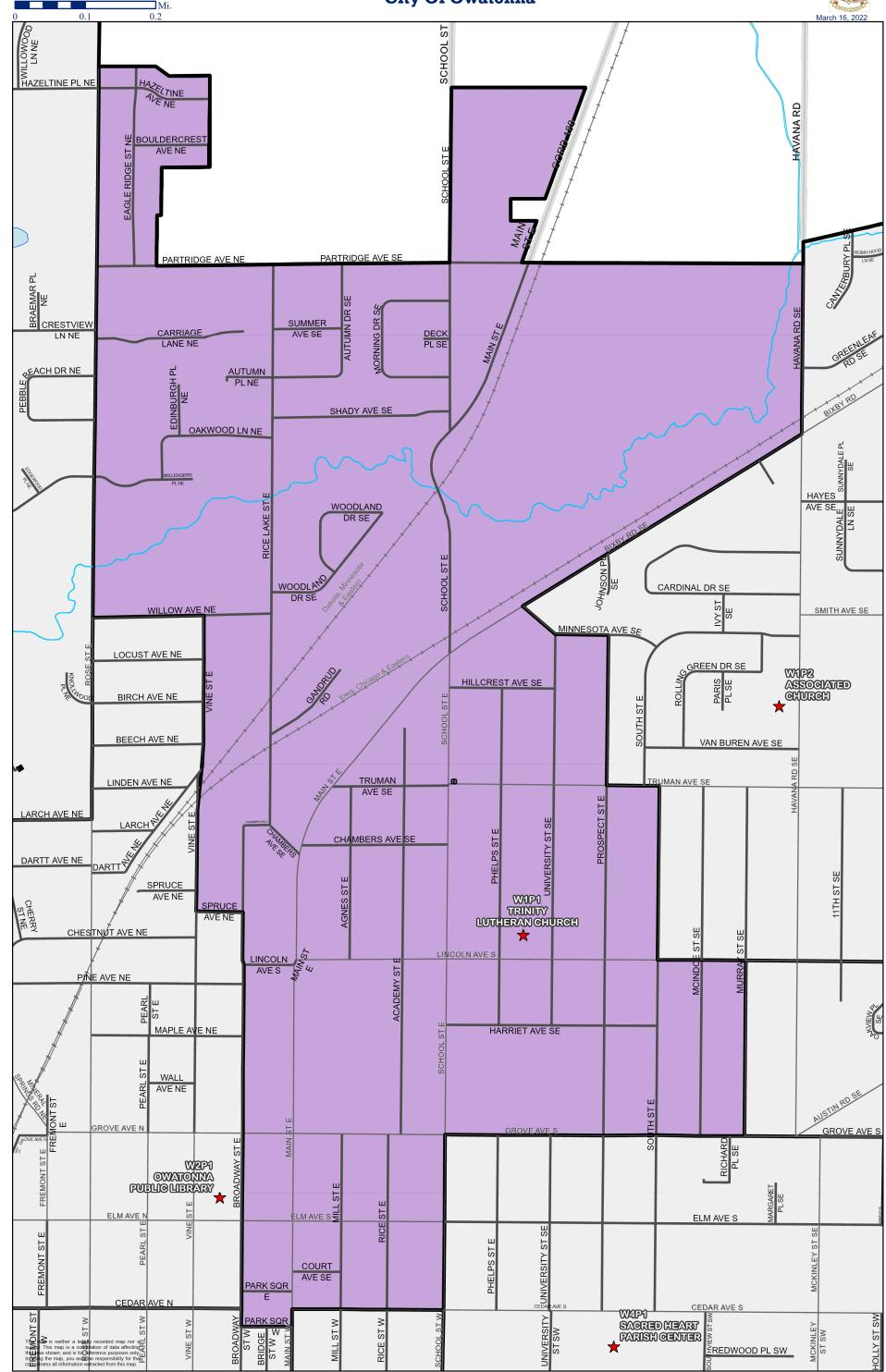


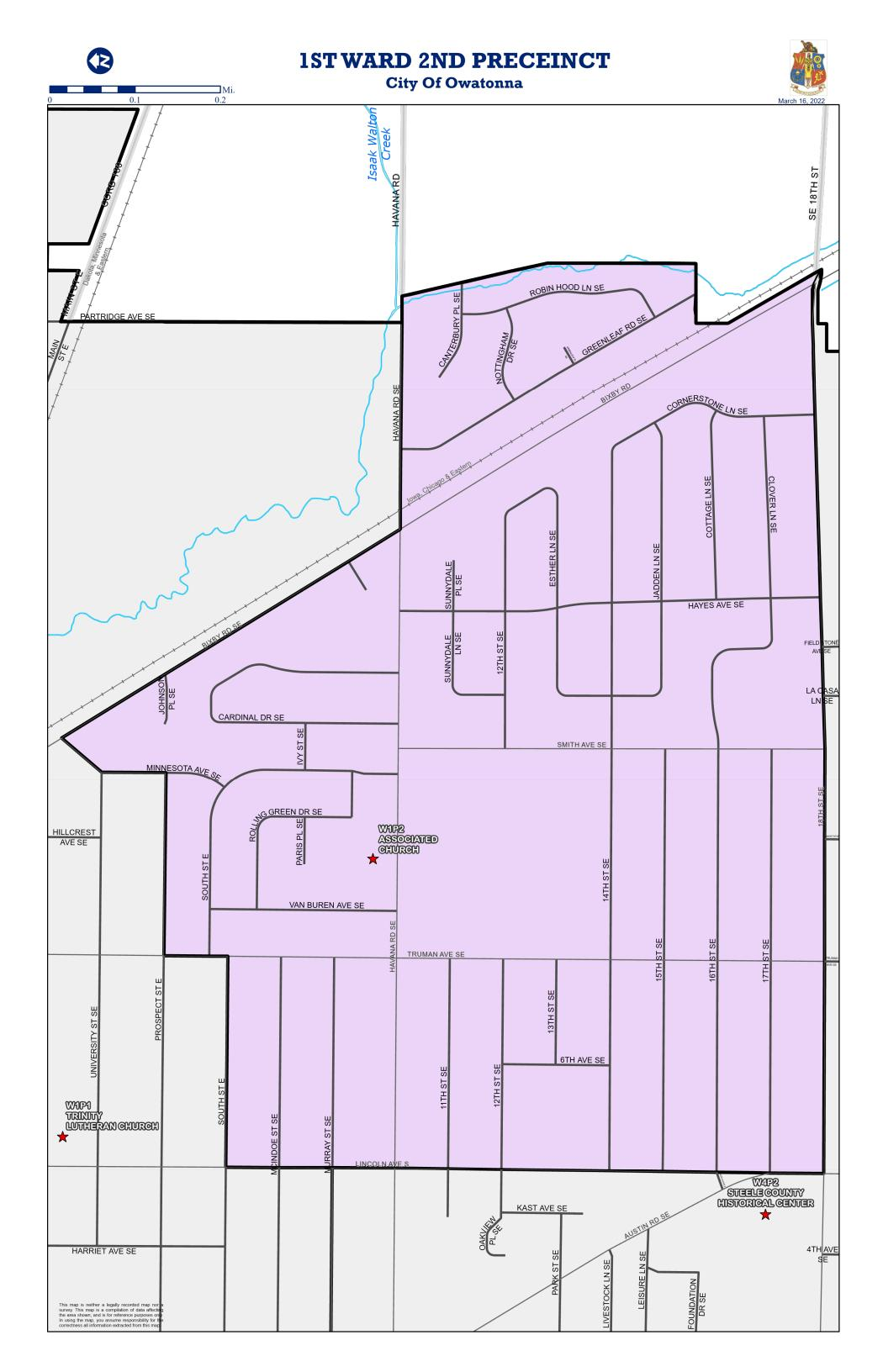


1ST WARD 1ST PRECINCT

City Of Owatonna



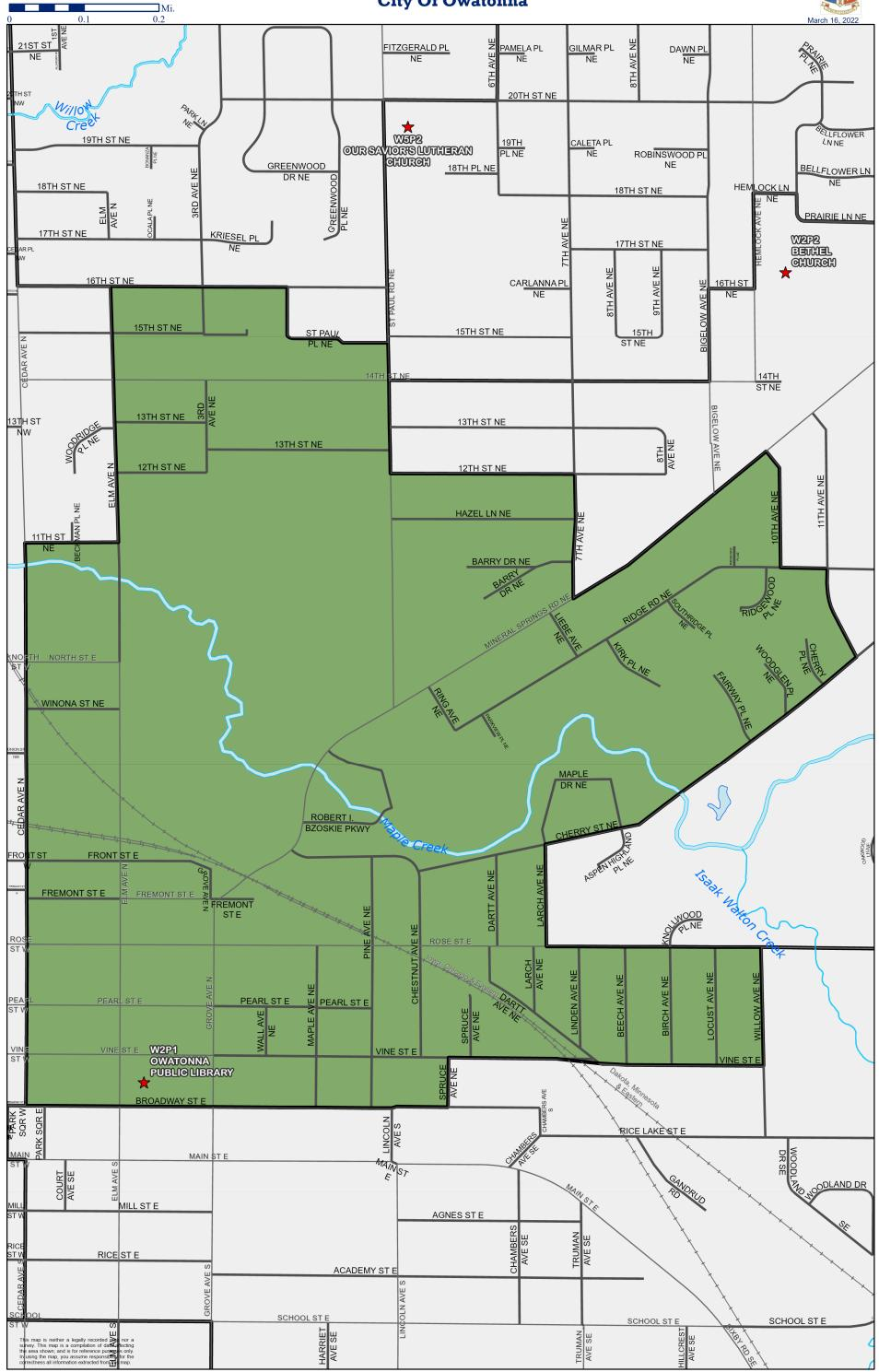






2ND WARD 1ST PRECINCT City Of Owatonna



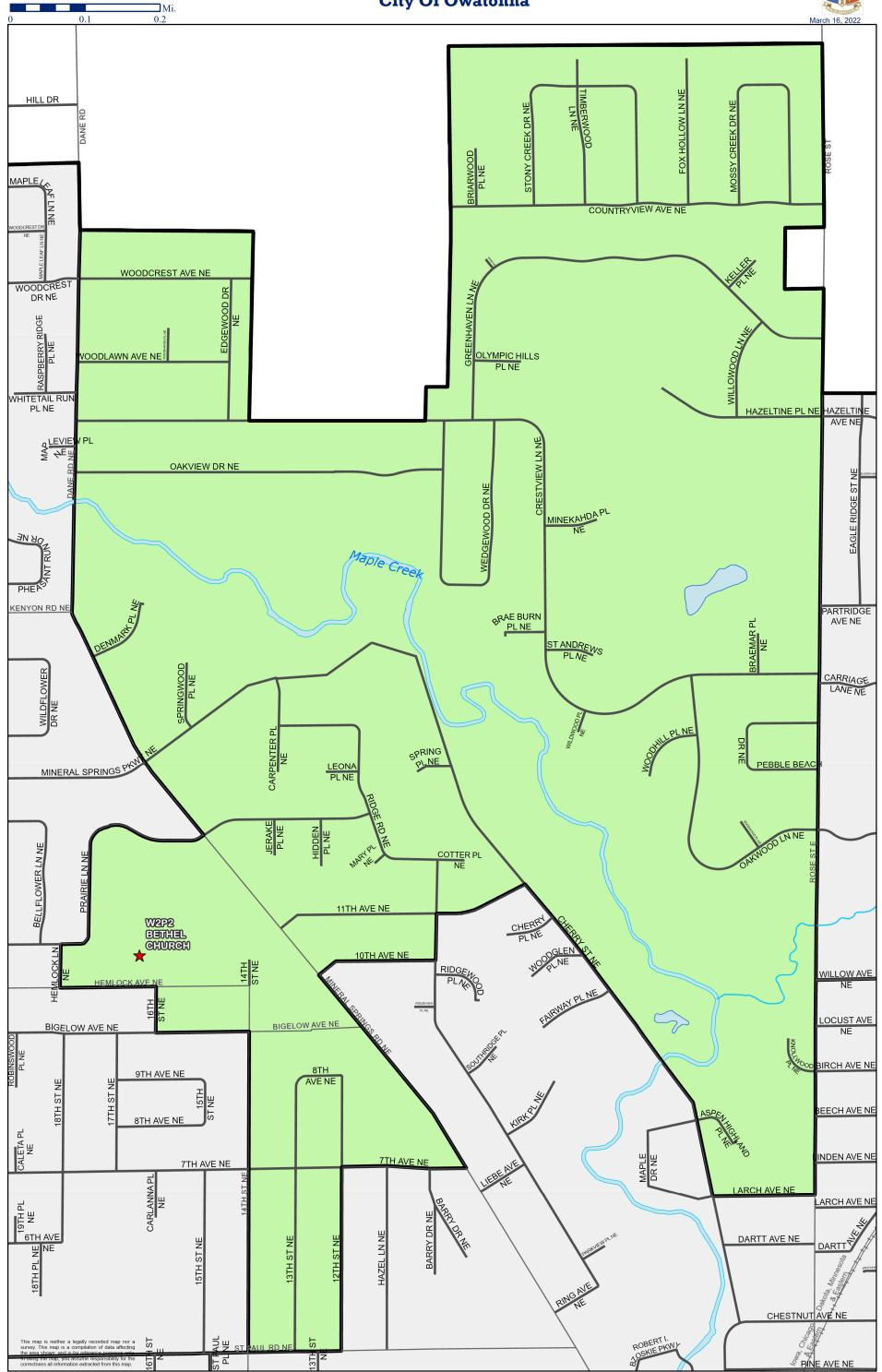


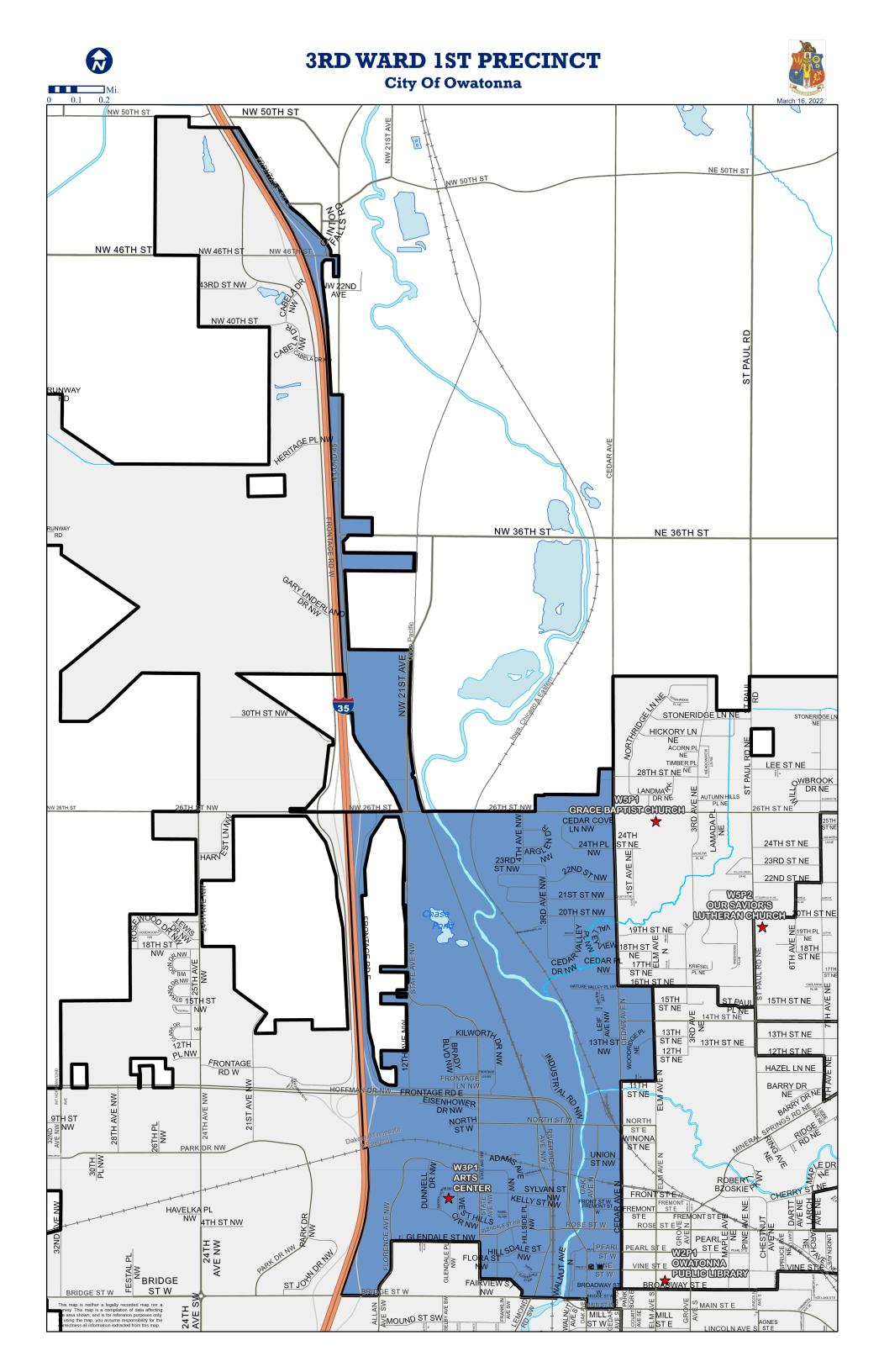


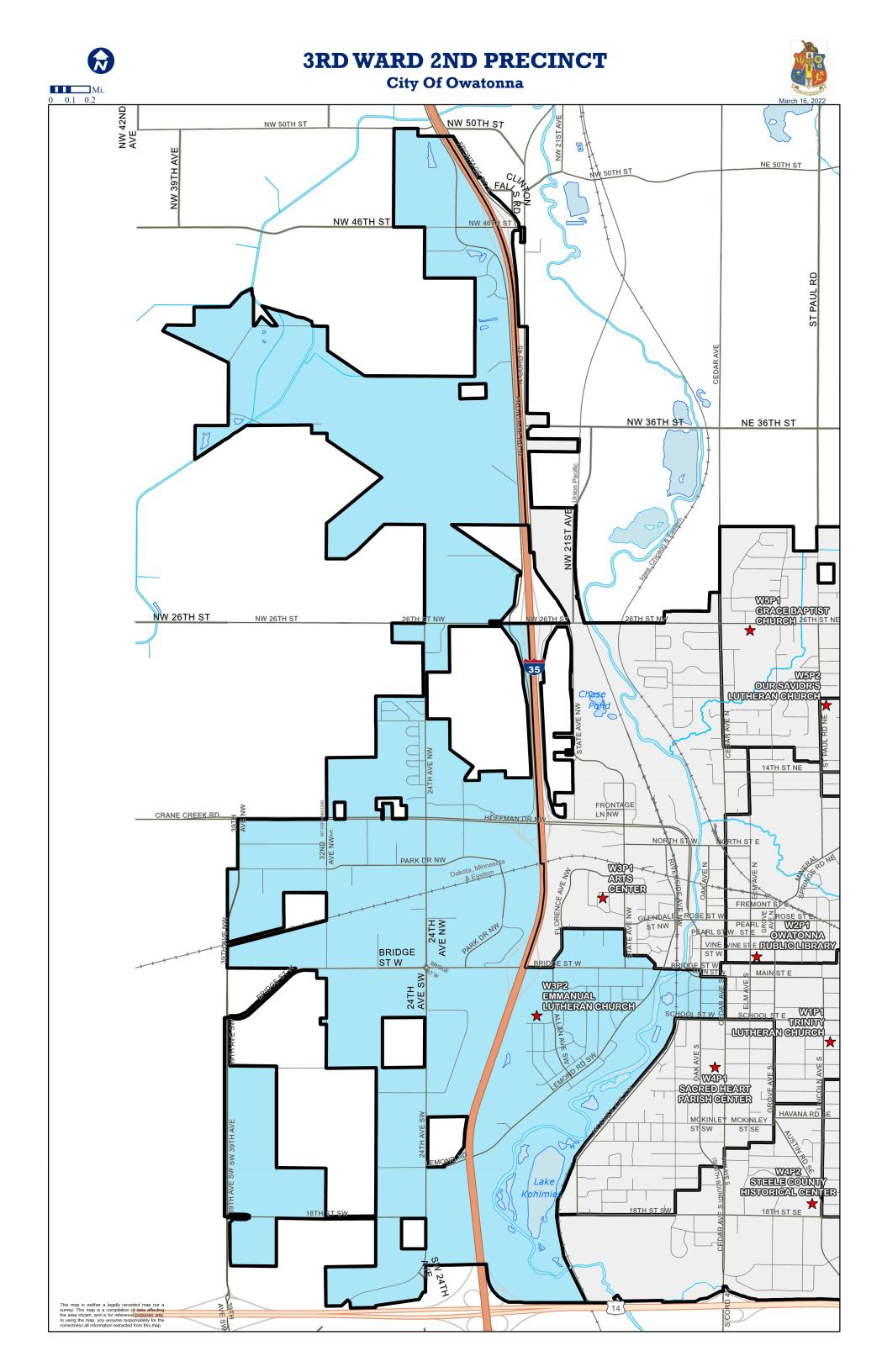
2ND WARD 2ND PRECINCT

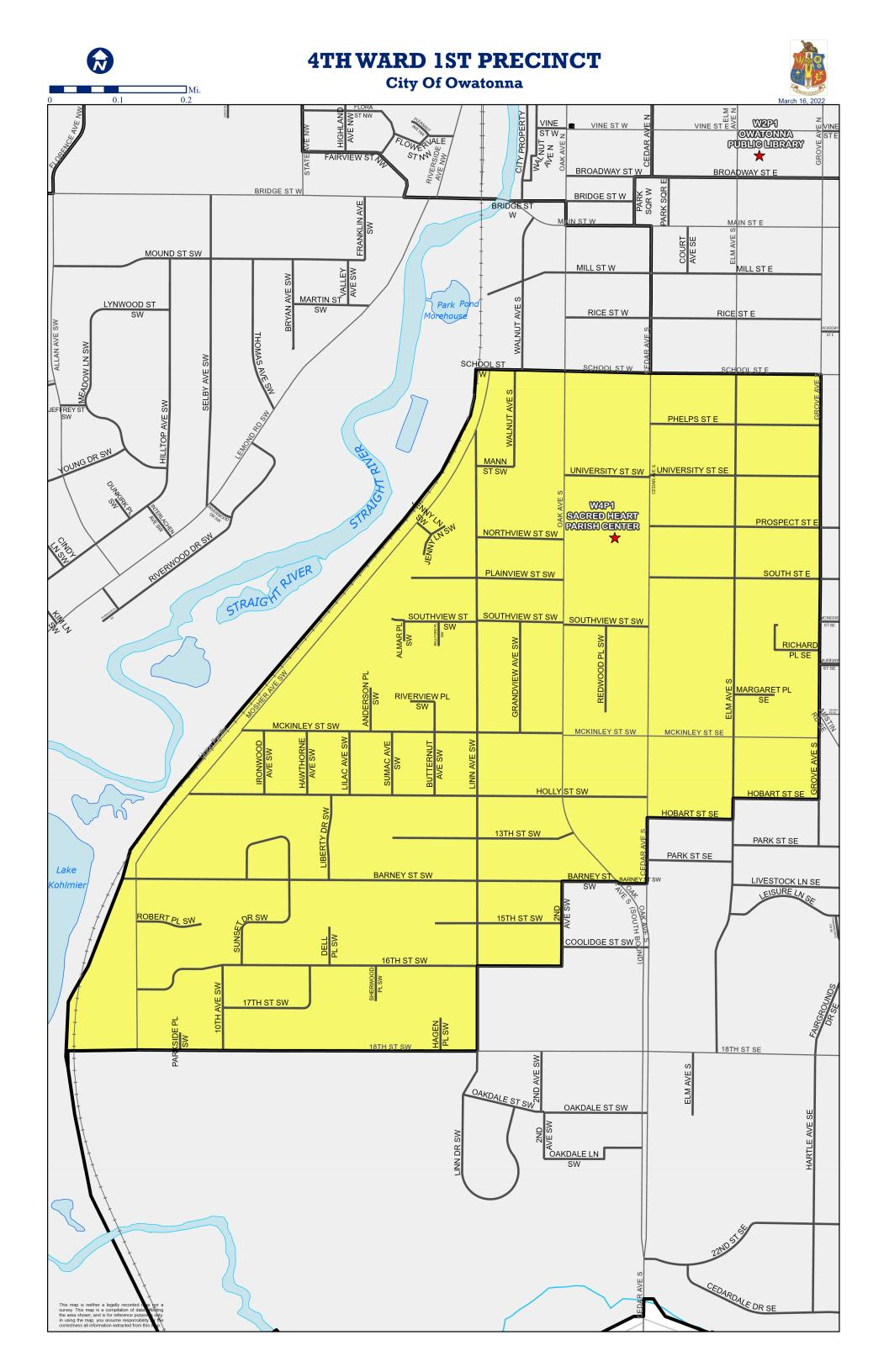
City Of Owatonna

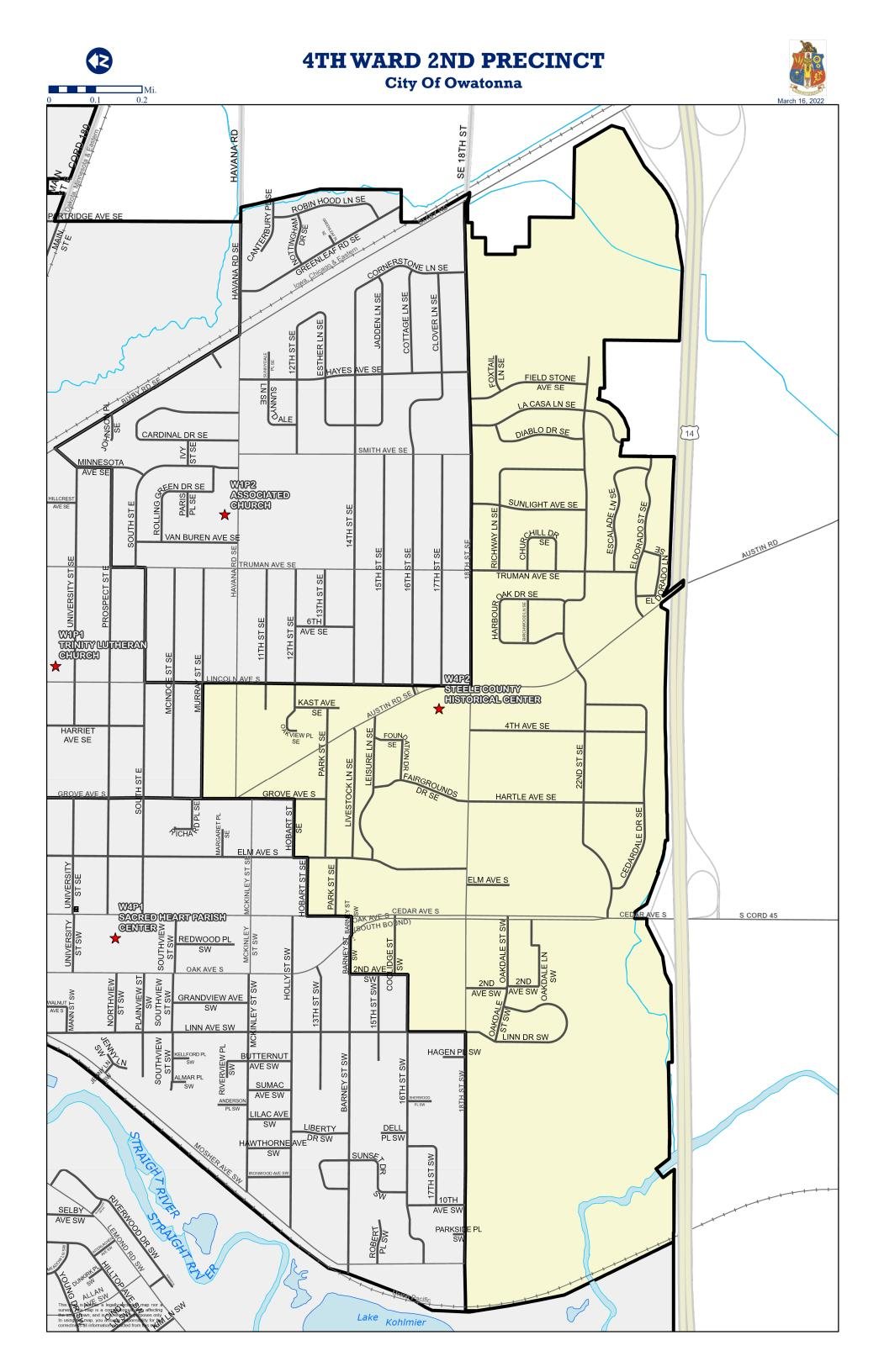














5TH WARD 1ST PRECINCT

City Of Owatonna



